

Business Plan 2025











Healthy Watersheds for Healthy Communities





A Message from the Chief Administrative Officer...

Rhonda Bateman, CAO

Lower Trent Conservation is pleased to have met our deliverables under Ontario Regulation 686/21 Mandatory Programs and Services. These deliverables included:

- An operation and maintenance manual for flood and erosion control structures
- An inventory of conservation lands
- A Watershed-Based Resource Management Strategy
- A Conservation Lands and Areas Strategy

These deliverables are good foundation documents that can be used to enhance our Strategic Plan and develop our annual workplan targets.

In our ongoing commitment to advance our information technology capacity we have engaged an IT consulting company to transition operations fully to a Cloud-based system in 2025. This advancement will improve accessibility and efficiency for staff working remotely and in the field. We will also be reviewing current and future online applications to streamline workflows and increase efficiency.

On the administrative front, we have several policies scheduled for review including the Capital Asset Management Plan, Information Management – Classification Structure and Retention Schedule Policy and our fire safety plans. Construction projects for 2025 include several updates and maintenance for our buildings and properties including window replacements and bridge decking.

Staff are enthusiastic about establishing and collaborating with the Proctor Park Pavilion Committee to promote the development of a new community-based asset within our conservation area. Brighton community members are encouraged to participate in development and fundraising efforts to begin our planning process. This initiative is anticipated to be a multi-year project

The 2025 Business Plan outlines additional work LTC proposes to accomplish throughout the year. We invite you to review our Strategic Plan on our website at www.LTC.on.ca to find the best way for you to contribute to achieving our shared vision of Healthy Watersheds for Healthy Communities.

Lower Trent Conservation – who we are...

The Lower Trent Region Conservation Authority (Lower Trent Conservation) was formed in 1968 under the *Conservation Authorities Act*. Our area of jurisdiction covers 2,070 km² and includes all, or portions of, seven municipalities.

The *Conservation Authorities Act* of Ontario provides the mechanism for establishing and administering a conservation authority. The *Act* reads:

The purpose of this Act is to provide for the organization and delivery of programs and services that further the conservation, restoration, development and management of natural resources in watersheds in Ontario.

Both the founding principles of the legislation and the legislation itself embody the three fundamental strengths of every conservation authority: local initiative, cost sharing, and watershed jurisdiction.

Local Initiative:

The conservation movement has been driven by and for the people for over 80 years. Community initiative is the strength and success of every conservation authority. Without this local motivation, an authority cannot be formed. People must first recognize the need for environmental action and request the provincial government to form a conservation authority. In making the request, watershed residents are contributing financially to the works of the organization and are participants in its direction.

Cost Sharing:

Traditionally, municipalities within the conservation authority and the provincial government shared the costs of funding conservation programs. Over time, the municipal share of the funding has increased significantly. Conservation authorities have expanded their partnerships to include other agencies and the community. A conservation authority flourishes when local people have enough enthusiasm and support for its programs.

Lower Trent Conservation is a member of Conservation Ontario - a network of 36 Conservation Authorities, all dedicated to conserving, restoring, and managing Ontario's natural resources on a watershed basis.

Watershed Jurisdiction:

A watershed – the area drained by a watercourse and its tributaries – is a natural geographic unit that crosses municipal boundaries. Conservation authorities can have jurisdiction over one or more watersheds. Since decisions and actions made in one location can affect upstream and downstream areas in other locations or other municipalities, watersheds are ideal units for protecting and managing the local environment. Conservation authorities are the only agencies in Ontario that manage natural resources on a watershed basis. Our Strategic Plan outlines our priorities, organizational commitments and environmental goals, which together, will help us thrive in this changing world.

The vision, mission, and our organizational commitments and environmental goals were all taken into consideration in development of the 2025 Business Plan.

VISION STATEMENT

Our Vision Statement is our dream. It is what we believe are the ideal conditions for our watershed - how things would look if the issues important to LTC and its partners were completely and perfectly addressed.

Our vision for the future is:

Healthy watersheds for healthy communities

Our vision exemplifies the link between a healthy environment and the economic and social health of our communities, as well as the physical and mental health of the people who live here.

MISSION STATEMENT


Our Mission Statement defines the purpose of Lower Trent Conservation. It talks about the present leading to the future - how we are going to achieve our vision.

Our mission is:

To protect land, water and living things by working with and inspiring others.

Our mission sets out our reason for being - to protect the local environment and recognize that we can't do it alone. We need to encourage others to take environmental action and work with other partners to achieve our goals.

Utilizing the strategic plan is a key component in helping Lower Trent Conservation prioritize our organizational commitments. We refer to the strategic plan to help direct the planning and decision making for the following year goals and objectives. The strategic plan is found at: https://ltc.on.ca/about-us/



Our Conservation Business

Lower Trent Conservation is in the business of protecting, enhancing, and restoring the natural environment. It is a business that builds healthier communities, improves the quality of life for residents, makes our area more appealing to visitors and new business, and helps ensure a more diverse and vibrant regional economy.

Lower Trent Conservation maintains a business approach to ensure accountability and transparency to our member municipalities, other partners, and the general public. The services provided are customer focused – local responses to local needs. Services and programs are delivered through diverse sources of funding and in partnership with municipalities, other agencies, volunteer groups, and our local communities.

MANDATED PROGRAMS

Planning and Regulations

Staff provide municipalities with formal comments under the *Planning Act* (e.g., severances, minor variances, official plans, zoning by-laws, etc.). Lower Trent offers technical advice to residents and developers for building and land use proposals. Appointed staff regulate development activities in environmentally sensitive areas such as wetlands, shorelines, and waterways. These services are aimed at ensuring that activities in environmentally sensitive areas will not result in a risk to public safety or property damage from flooding or erosion hazards. This preventative approach also ensures that wetlands and waterways are protected.

Flood Protection

Lower Trent Conservation provides services to reduce the threat of property damage and loss of life from flooding. These services include flood forecasting and flood warning, and the operation and maintenance of 10 flood and erosion control structures (dam, flood walls, berms, weirs, and overflow channels). Public education and awareness on flood and erosion control and natural hazards is key to preparedness and safety.

Low Water Response

Lower Trent Conservation assists in the coordination and support of local response in the event of a drought. Staff monitor local water levels and precipitation closely and work with local water users to reduce demand and mitigate effects of water shortages, encouraging voluntary water conservation measures. The program is based on the Ontario Low Water Response Program.

Conservation Lands

Lower Trent Conservation owns 1,503 hectares of environmentally sensitive lands which form part of a regional system of protected landscapes. Our properties range in size from small parks to over 650 hectares. Ten properties are classified as Conservation Areas and provide venues for healthy and active lifestyles such as hiking, bicycling, fishing, canoeing, and other recreational activities. Staff maintain the facilities and lands and facilitate special events on the properties. Conservation Area Habitat Restoration is vital to decrease invasive species populations and increase native species habitat. Seven Natural Habitat Areas, while open to the public, are left in a natural state with no maintained trails or recreational facilities.

Regional Source Protection Program - Trent Conservation Coalition

Lower Trent Conservation is the program lead for the Trent Conservation Coalition (TCC) Source Protection Program, aimed at protecting the sources of water (rivers, lakes, aquifers) used for municipal drinking water systems. Staff provide administrative and technical support to the Source Protection Committee in its role of updating the source protection plans and monitoring and reporting on implementation progress. The TCC includes the jurisdictions of five Conservation Authorities within the Trent River Watershed – Crowe Valley, Ganaraska Region, Kawartha, Lower Trent and Otonabee Conservation Authorities and additional areas outside of the CAs jurisdiction within the Trent River watershed in Peterborough and Haliburton Counties.

Local Drinking Water Source Protection Services

Lower Trent Conservation provides Risk Management Official/Risk Management Inspector services and a Source Protection Education and Outreach program on behalf of local municipalities. These services help to implement the Trent Source Protection Plan, which came into effect on January 1, 2015.

Environmental Monitoring and Reporting

LTC participates in the provincial water monitoring programs including the Provincial Water Quality Monitoring Network and the Provincial Groundwater Monitoring Network.

NON-MANDATED PROGRAMS

Environmental Monitoring and Reporting

In addition to the provincial monitoring programs, staff sample rivers and streams to better understand watershed health. Our monitoring activities include the Ontario Benthos Biomonitoring Network. The data is used to evaluate and report on existing conditions within the watershed and helps to establish targets for protection and rehabilitation activities for our municipal partners.

Youth Education

Staff provide conservation education programs to students of all ages including the Tri-County Children's Water Festival and programming for schools, youth groups, and day camps. Lower Trent also hosts and attends community events, provides workshops, and distributes publications and other conservation information to help the public learn about the protection of local natural resources.

Stewardship and Community Outreach

Lower Trent Conservation works with landowners and other partners to encourage proactive stewardship of land and water resources. Staff provide information and advice to landowners about a variety of topics including tree planting, shoreline naturalization, invasive species control, and species at risk protection. Grants are available for land stewardship projects and sell native trees and seedlings for spring planting.

ENABLING SERVICES

Corporate Services oversees the business administration of the Conservation Authority as well as external relationships. It includes office and financial administration, human resources and asset management, and program planning and development. Corporate services staff manage the computer network and information systems, provide digital mapping and communications support to other Lower Trent Conservation programs. Customer relations, partnership building, fundraising, communications, and marketing fall under the realm of corporate services.

Financial and Human Resources

In terms of financial management, constant vigilance is needed to ensure that the funding received from our member municipalities, the provincial and federal governments, other partners, agencies and donors is spent wisely for the betterment of our watershed. Ongoing effort is put into establishing partnerships to collaborate on watershed projects, and to seek funding support from other organizations to help get local conservation work done.

Lower Trent Conservation has established policies and procedures to set out administrative controls to: ensure health and safety with fair and consistent treatment of staff; provide guidance to staff for program implementation; and ensure compliance with government legislation. These are reviewed and updated regularly to ensure they are relevant and compliant with legislation.

Information Management and Geographic Information System (GIS)

As a knowledge-based, service-oriented organization, the accessibility of our information is an important part of our program. A significant amount of our data is displayed visually as maps, through our Geographic Information System (GIS). A wide range of map products is used by staff to assist with making decisions about land use planning and regulations, managing our conservation lands, and delivering stewardship programs. Lower Trent Conservation also assists municipalities and other agencies with GIS projects on a fee for service basis.

Communications

Corporate communication activities include media relations and production of annual reports, displays, brochures, and other communications products. In addition to traditional media, LTC uses our website and social media (e.g., Facebook) to keep our municipal partners, watershed residents and other stakeholders, staff and the Board of Directors, up to date on programs and events.

Fundraising


As a non-profit registered charity, Lower Trent Conservation has developed a fundraising program to support our conservation efforts. This includes grant writing, direct requests to businesses and private donors, and fundraising campaigns. Many of our donated funds are currently directed to "Connecting Kids with Nature" in support of youth environmental education initiatives.

SIGNIFICANT PARTNERSHIP PROGRAMS

Bay of Quinte Remedial Action Plan

The Bay of Quinte was designated an Area of Concern in 1985 by the International Joint Commission under the *Great Lakes Water Quality Agreement* between Canada and the United States. The environmental concerns included excess nutrients, persistent toxic contamination, bacterial contamination, and the loss or destruction of fish and wildlife habitat. Impairments to beneficial uses, such as drinking water, fish, and recreation, are termed "Beneficial Use Impairments."

Lower Trent Conservation administers the Bay of Quinte Remedial Action Plan and provides communications and technical support specifically targeted at the issues present in the Bay. Lower Trent Conservation and Quinte Conservation co-chair the Bay of Quinte Restoration Council. The Restoration Council includes agencies from all levels of government, as well as local representatives to implement the Remedial Action Plan and undertake actions to rehabilitate the Bay.



Projects for 2025

As well as our regular business activities, Lower Trent Conservation has recognized program improvements to achieve the priorities identified in the Strategic Plan. These program improvements scheduled for 2025 will be undertaken as financing allows.

OUR ORGANIZATIONAL COMMITMENTS

- Implement Information Technology priorities, including Cloud-based systems
- Develop an electronic signatures policy
- Asset Management Plan Update
- Investigate Natural Asset Management Planning
- Explore additional funding opportunities

ENVIRONMENTAL GOALS

ADVANCE WATERSHED KNOWLEDGE


- Standardize the use of mobile field applications to increase efficiency
- Complete Standard Operating Procedures for Planning and Regulations staff
- Develop clear Terms of Reference for Environmental Impact Studies
- Develop Standard Operating Procedures for Conservation Lands staff

PROTECT LAND AND WATER RESOURCES

- Ensure public access to updated floodplain mapping and reports
- King's Mill Conservation Area internal building repairs
- Begin updating wayfinding and donation signage within the conservation areas and kiosks

SUPPORT SUSTAINABLE, HEALTHY COMMUNITIES

- Establishment of a community group to advance the development of a new pavilion at Proctor Park Conservation Area
- Begin necessary repairs to Goodrich-Loomis Conservation Area railings and bridges
- Complete AODA requirements for the Trent Conservation Coalition website



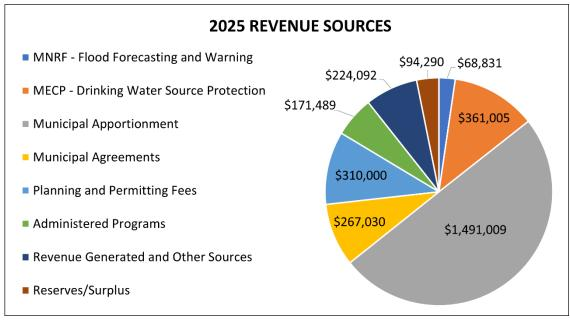
INSPIRE OTHERS TO TAKE ACTION

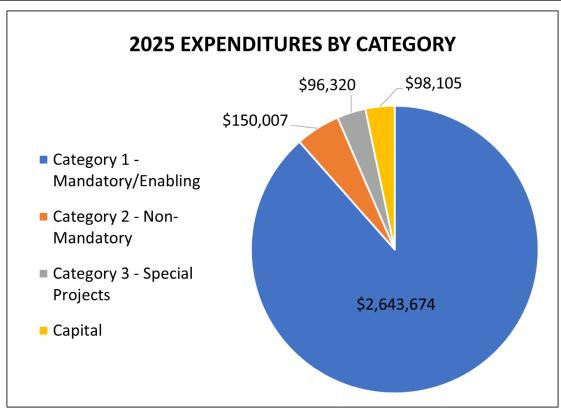
- Elevate the success of our popular Annual Native Plant Sale, fostering community engagement
- Build on the Trail Steward Volunteer Program increase participation and reporting methods
- Create a Volunteer Recognition Program to celebrate and acknowledge the invaluable contributions of our volunteers
- Collaborate with educational institutions for experiential learning opportunities
- Continue to offer targeted programming for students to actively participate in the enhancement and restoration of conservation lands, providing hands-on experience
- Elevate community-driven projects such as tree planting days, clean-up events, or habitat restoration, creating opportunities for hands-on involvement
- Utilize social media platforms to educate the public by sharing success stories, highlighting conservation efforts, and providing informative content on environmental issues
- Encourage community members or businesses to sponsor specific conservation areas or projects, providing recognition and updates on their impact.



LOWER TRENT REGION CONSERVATION AUTHORITY

2025 BUDGET DETAILS - BOARD APPROVED 2024-12-12





Monitoring Success

Healthy Watersheds for Healthy Communities

LTC will spend \$2,643,674 to provide mandated services including natural hazard management, drinking water source protection, operate conservation areas and maintain trails, and manage other sensitive environmental lands, provincial water quality monitoring and corporate services. Under Category 2 LTC will spend \$150,007 to provide planning services, local water quality monitoring and drinking water risk management and education services. Under Category 3 programs, LTC will spend \$194,425 to provide youth environmental education, promote stewardship and undertake community outreach.

In addition to the funds shown in the budget, Lower Trent Conservation receives funds to deliver its significant partnership programs. Approximately \$120,000 is received from the federal and provincial governments to deliver the Bay of Quinte Remedial Action Plan on behalf of local partner. Approximately \$412,400 is received from the provincial government to deliver the Regional Drinking Water Source Protection program.

Lower Trent Conservation releases its Annual Report and Audited Financial Statements in March. Staff track and report on progress made in implementing the goals and priorities set out in the Strategic Plan through regular quarterly program reports to the Board of Directors.







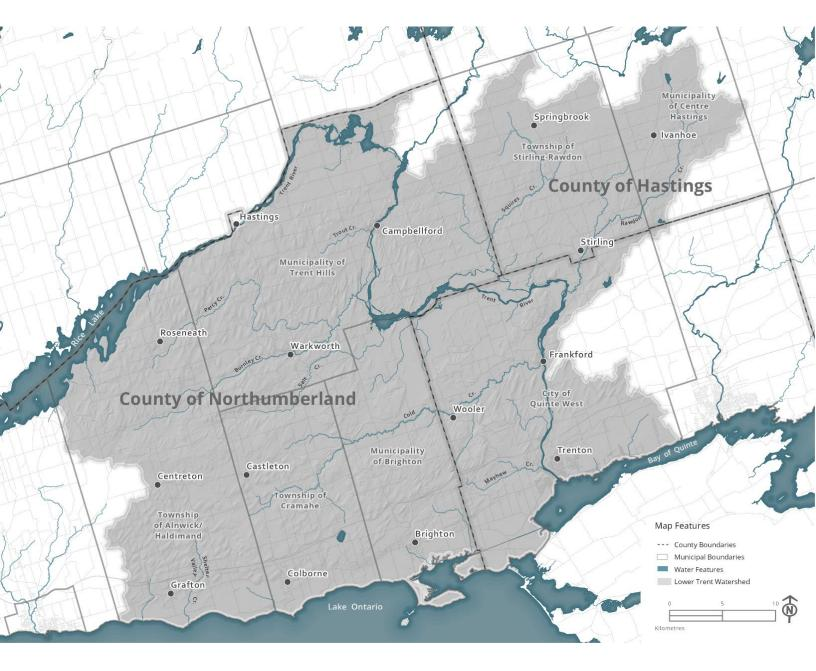


What it means to your municipality?

Municipal	Lower Trent Conservation Services
Services	"specialist staff expertise shared among municipalities"
Planning and	
Building	 Professional environmental planning expertise, including a network of provincial experts through Conservation Ontario and provincial ministries
Dunung	 Provincial policies and standards on environmental matters brought into the municipal
	decision-making process based on Board of Directors approved local policies
	 Delivery of regulations to provide hazard land, floodplain, and wetland protection in a
	manner that coordinates with municipal planning responsibilities
	Input into official plans, community plans, zoning by-laws regarding natural hazard and
	water protection
	Advice on <i>Planning Act</i> applications (severances, subdivisions, zoning by-law)
	amendments, etc.)
	Support for municipality when other reviews or approvals are required
Emergency	Information and programs inform municipal emergency response planning
Services	responsibilities
	Flood forecasting and warning
	Low water response
	Mapping (floodplains, wellhead protection areas, intake protection zones)
	Operation and maintenance of flood and erosion control structures
	Watershed data collection for water budget and extreme event analysis and modelling
	Regulation of natural hazards reduces municipal liability when severe weather events
	occur
Water	Drinking Water Source Protection
Infrastructure	Surface water monitoring
	Groundwater monitoring
	Environmental monitoring
	Infrastructure review
Tourism and	• Conservation Areas for year round passive recreation opportunities (hiking, snowshoeing,
Recreation	cross-country skiing, picnicking, geocaching)
	Acquisition and protection of ecologically valuable lands
	Active outdoor living programs (hikes, events)
	Children's environmental programs (e.g., Water Festival)
	Facilities for environmental education and outdoor sport/special events at Goodrich-
	Loomis and Proctor Park Conservation Areas
	Hunting opportunities in Murray Marsh
Economic	Contributes to development of desirable communities to live, work, and play (clean)
Development	water, green space, outdoor tourism, environmentally aware residents)
	Extra dollars drawn into the local community (government and business grants, private
	donations)
Custoinable	Lower Trent Conservation buys locally from many community businesses and suppliers Description of good staylords in and love impact, cooled in the development.
Sustainable and Resilient	Promotion of good stewardship and low impact, ecologically sustainable development Monitoring and superting an unstargled health to identify program priorities.
Communities	 Monitoring and reporting on watershed health to identify program priorities Native Plant Sale
Communities	
	Shoreline naturalization (landowner advice and grants) Protection of surface water and groundwater resources.
	Protection of surface water and groundwater resources Wetland protection and onbancement and habitat and highly conservation.
	Wetland protection and enhancement and habitat and biodiversity conservation Improvement and protection of the Pay of Quinto to ensure long term health and
	• Improvement and protection of the Bay of Quinte to ensure long-term health and benefits to the community (through administration of the Bay of Quinte Remedial Action
	Plan)
	T turij

Member Municipalities

Township of Alnwick/Haldimand Municipality of Centre Hastings City of Quinte West Municipality of Trent Hills Municipality of Brighton Township of Cramahe Township of Stirling-Rawdon



Working with Others

Partners in Conservation

Lower Trent Conservation's Board of Directors and staff work with a growing number of partners who share our concern for the future of our region's environment. Lower Trent Conservation has worked with every sector of the community – from school children, individual landowners, and service clubs to major corporations, colleges, and government ministries – to achieve our collective vision of a healthy environment. Our partners provide information, ideas, labour, and funding.

Conservation Donors

Lower Trent Conservation, as a non-profit organization, relies on donations to support delivery of our programs. Maintaining our exceptional youth environmental education programs through donations from businesses, foundations, community organizations, and the general public.

Volunteers for Conservation

Lower Trent Conservation's "Volunteers for Conservation" program offers opportunities for individuals to get involved with local environmental projects. These dedicated groups and individuals devote time and energy to various local conservation projects.

Trail Stewards Volunteer Program

Lower Trent Conservation's "*Trail Stewards Volunteers*" program provides opportunities for nature enthusiasts to actively engage in maintaining and reporting on the trails in our conservation areas. These committed volunteers lend their time and effort to help maintain and improve the natural beauty of the trails, ensuring they remain safe, accessible, and enjoyable for everyone



We thank all of our partners, donors, and volunteers and look forward to working with you and others toward our common vision of healthy watersheds for healthy communities.